



Downtown Trails

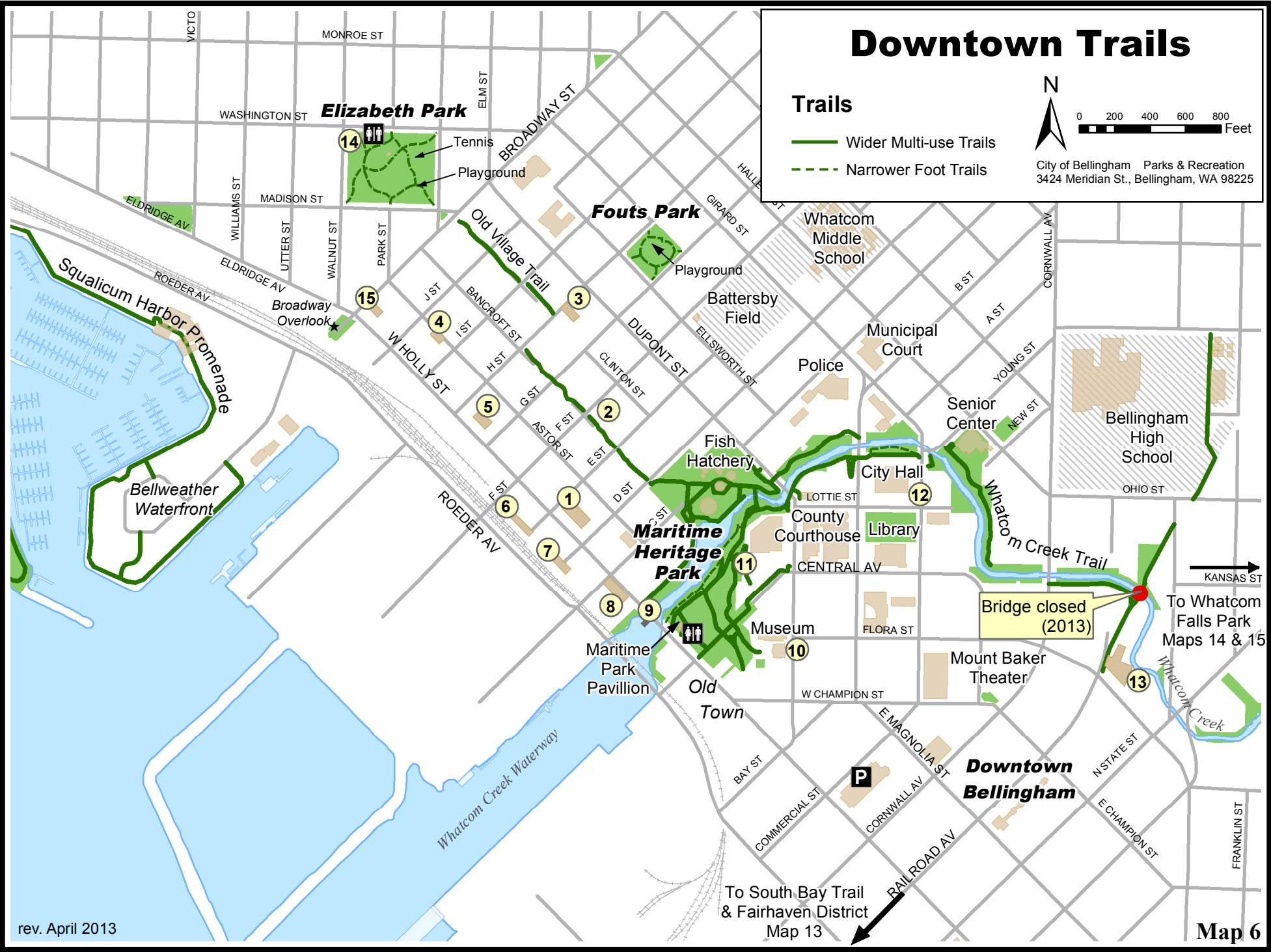
Trails

-  Wider Multi-use Trails
-  Narrower Foot Trails



0 200 400 600 800 Feet

City of Bellingham Parks & Recreation
3424 Meridian St., Bellingham, WA 98225



DOWNTOWN TRAILS

OLD VILLAGE TRAIL

TRAIL DESCRIPTION: This urban trail through the Lettered Streets neighborhood is sometimes shared with traffic entering driveways and private property. The trail connects Old Town with Elizabeth Park and surrounding neighborhoods. Please keep your dogs on leash along this busy, urban trail.

TRAILHEADS: North access at Broadway St. South access and parking lot at Maritime Heritage Park.

MILEAGE: 0.5 mile from Broadway St. to Maritime Heritage Park

WHATCOM CREEK TRAIL (WEST) and Maritime Heritage Park

See Maps 14.

DOWNTOWN WATERFRONT TRAILS

Squalicum Harbor Trail, maintained by the Port of Bellingham, starts at Bellwether on the Bay, located on Bellwether Way, and follows the Squalicum Harbor shoreline.

South Bay Trail starts at Railroad and Maple and runs along Bellingham Bay. See Map 13. Dogs must be on leash.

THE DOWNTOWN HISTORICAL LANDMARKS WALKING TOUR

Several historical landmarks located in Downtown Bellingham are shown on this map. For a detailed history of each landmark, visit the City's history website:

<http://www.cob.org/services/neighborhoods/historic/tour/index.aspx>

Legend

1. Territorial Courthouse (a.k.a. Richards Building) (1858, NRHP)
2. Pickett House (1856, NRHP)
3. First Congregational Church (c. 1902)
4. Immanuel School of Industries (1906, NRHP)
5. Lottie Roth Block (1890, NRHP)
6. Great Northern Freight Depot (1905)
7. Great Northern Passenger Depot (1927, NRHP)
8. Andall Building (1913)
9. Waterfront Tavern (c. 1910)
10. New Whatcom City Hall (1892-93, NRHP)
11. Salmon Woman Totem Pole (2000)
12. Bellingham City Hall (1939)
13. Whatcom County Railway & Light Power Station (1908-1912)
14. Elizabeth Park (1906)
15. Aftermath Club (1904, NRHP)